# BH Resolve Mobile

A Mobile application to connect the citizen with the Municipality

Cristóferson G. M. Bueno – Prodabel Latin American Geospatial Forum November 11th 2015





#### Abstract

The **BH Resolve Mobile** is an innovative solution for Android and iOS that makes the request and monitoring tasks of municipal utilities simpler for Belo Horizonte citizens. It makes use of geo-referenced information and is integrated into the service of the city of Belo Horizonte management system (SACWEB) being not face another channel for use by citizens.

The application uses the digital map of the city (BHMap), developed and maintained by Prodabel for geolocation of requests to be registered.

Today, the city of Belo Horizonte receives an average of nearly 200,000 public service requests per year.

#### Content

- Objective;
- Sacweb;
- Challenges;
- BH Resolve Mobile Architecture;
  - BHMap;
  - Geocoder;
  - PostGIS;
- Mobile Development
  - Ionic Framework;
- BH Resolve Mobile;
- Final Considerations

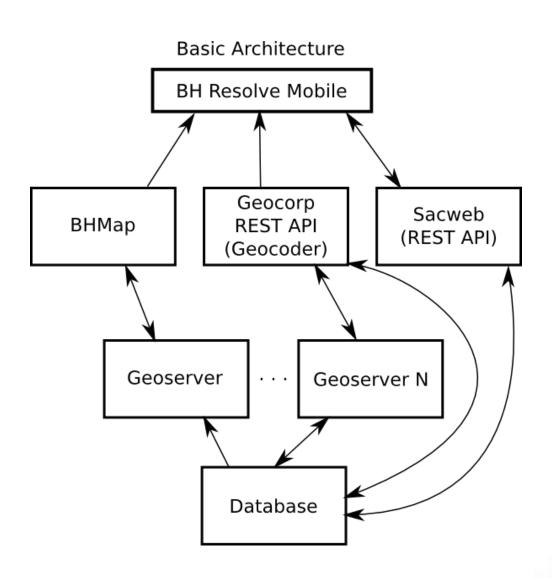
## Objective

- Qualify Prodabel to develop applications for mobile platform;
- Bring our best enforces in geospatial technology to citizens;
- Simplify the interactions of citizens with the municipality;

## Challenges

- Developer for Apple platform requires specific hardware and software;
- Acquire specific hardware in public administration is hard, because bidding legislation which intend to avoid frauds;
- Support multiple platforms with different software stack, frameworks and languages;

#### BH Resolve Mobile - Architecture



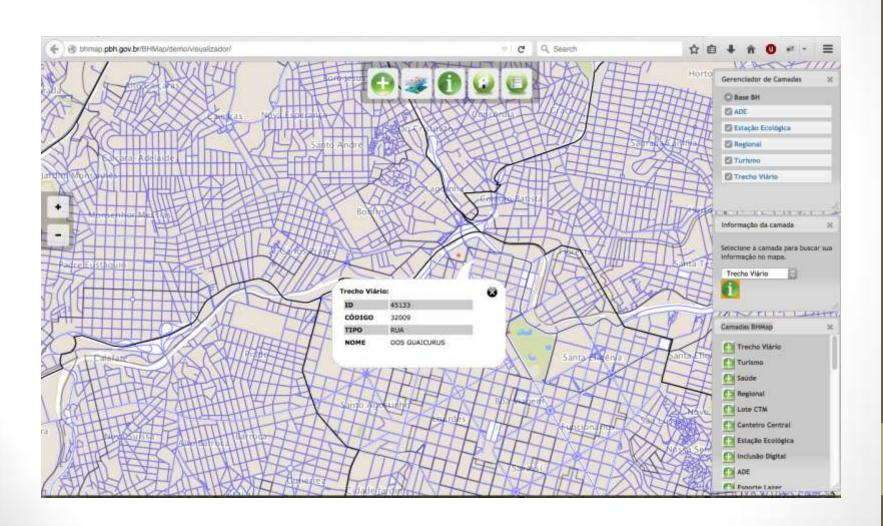
### Sacweb - Citizen Assistance System

- Sacweb is the main application for citizen attendance for Belo Horizonte City Hall;
- It provides 380 different services online;
- Citizens also can request some of Sacweb services trough #156 phone number;
- All the flow of attendance for the requests, even those originated by phone are concentrated in Sacweb;
- Duplicated demands are treated by the application;
- This system exists for about 7 years;
- Unfortunately one drawback of the system is the necessity of user access the website and complete a extend form to open the request;
- Not adapted to mobile devices and small screens;

### **BHMap**

- A Web Map to given freedom;
- Google Maps are great, but it isn't free and their data are not as accurate as ours;
- We need a platform to provide independency and make easy for any web developer at Prodabel to build geospatial applications;
- Built on top of OpenLayers;

# BHMap sample



#### Geocoder

- REST Web Service;
- Identify addresses of Belo Horizonte, by text our coordinates;
- Uses the official address database from Belo Horizonte;
- Geospatial data in JSON and WKT
- Daily updated;

### Mobile Development

- The app was developed using open source technologies:
- Front-end:
  - Ionic Framework Hybrid Mobile Framework ,
    - Apache Cordova / Adobe Phonegap;
    - AngularJS
  - BHMap Web Map based on OpenLayers
- Back-end:
  - Web Service REST Java Jersey;
  - Geoserver For provide the layers;

#### BH Resolve Mobile

- This is the first version of the app
- The 10 most requested services at Sacweb represent about 60% of all the 200,000 yearly requests.
- We selected 5 out of 10 most requested services through the Citizen Assistance System - SACWEB and make it available at mobile
  - 1. Pothole-filling,
  - 2. Disposal of soil and civil construction waste on public areas,
  - 3. Rat control,
  - 4. Tree pruning on public areas,
  - 5. Dirty vacant lots.

#### BH Resolve Mobile

- Available for the two major mobile platforms, Android and iOS;
- Build and supported only with Open Source technology;
- Zero dependency of licensee or third platforms. Every piece of software are under domain of Prodabel and runs in it own Datacenter;
- Friendly for mobile and easier for users;
- Geospatial information are transparent for the users;
- Requests are enriched by photos with spatial information embedded;



Carregando...







Tapa Buraco



Terra, Entulho e Bota-fora depositados em área pública



Controle de Roedores



Corte e Poda de Árvores em área pública



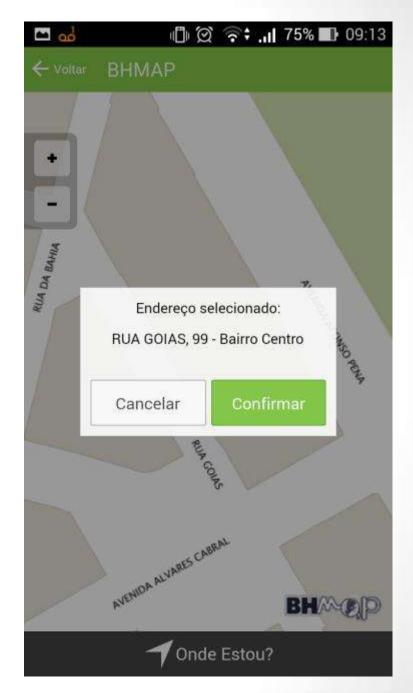
Lotes Vagos Sujos e/ou sem Capina

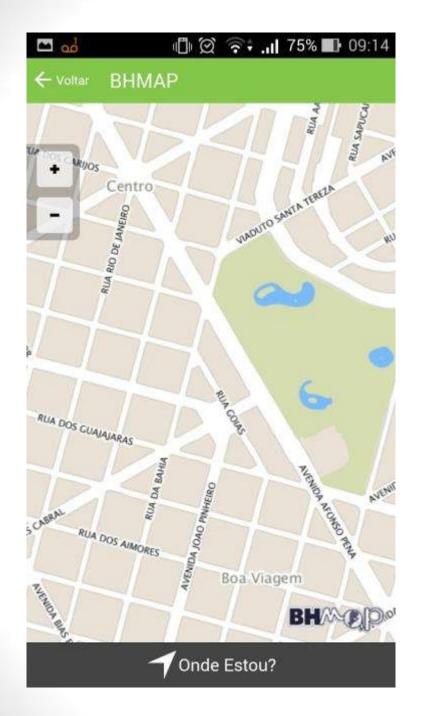


Discar 156

Ligando 156 você poderá solicitar outros serviços









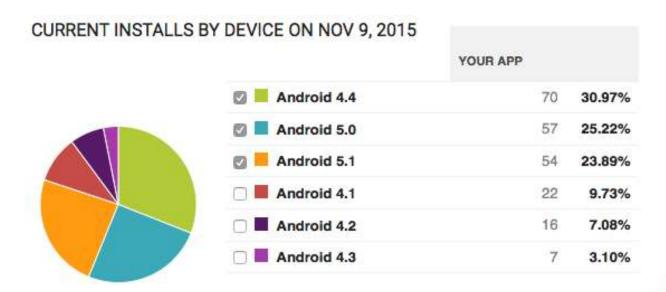
#### Final considerations

- The app can be downloaded at Google Play https://goo.gl/CH043O
- We are waiting for the Apple Store authorization for publishing it in iOS platform;
- In less than a week, 100 Android devices had the application installed. Even before any media advertised the application;
- Now, less then a month from the launch there are almost 300
  Android devices with the application;
- The repercussion in television, newspapers and magazines was beyond the expectation;
- Ranked with 4,25 stars at Google Play;
- Since it was based on open source technology, this app could be a model to be used by any municipality.

#### Final considerations

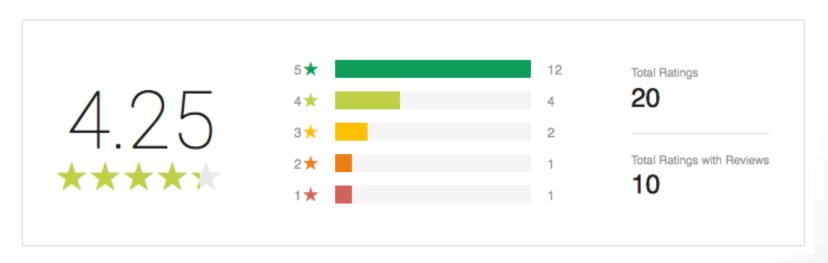






#### Final considerations

RATINGS & REVIEWS OVERVIEW Export as CSV



### Thanks!

- Questions?
- Contact:
  - Cristóferson Bueno
  - cbueno81@pbh.gov.br
  - +55 31 3277-8335